



REGIONAL SPECIALISED METEOROLOGICAL CENTRE-TROPICAL CYCLONES, NEW DELHI TROPICAL CYCLONE ADVISORY NO. 12

FROM: RSMC TROPICAL CYCLONES NEW DELHI DATED 04.12.2023

FROM: RSMC -TROPICAL CYCLONES, NEW DELHI

TO: STORM WARNING CENTRE, NAYPYI TAW (MYANMAR) STORM WARNING CENTRE, BANGKOK (THAILAND) STORM WARNING CENTRE, COLOMBO (SRILANKA) STORM WARNING CENTRE, DHAKA (BANGLADESH) STORM WARNING CENTRE, KARACHI (PAKISTAN) METEOROLOGICAL OFFICE, MALE (MALDIVES) OMAN METEOROLOGICAL DEPARTMENT, MUSCAT (THROUGH RTH JEDDAH) YEMEN METEOROLOGICAL SERVICES, REPUBLIC OF YEMEN (THROUGH RTH JEDDAH) NATIONAL CENTRE FOR METEOROLOGY, UAE (THROUGH RTH JEDDAH) PRESIDENCY OF METEOROLOGY AND ENVIRONMENT, SAUDI ARABIA (THROUGH RTH JEDDAH)

IRAN METEOROLOGICAL ORGANISATION, (THROUGH RTH JEDDAH) QATAR METEOROLOGICAL DEPARTMENT (THROUGH RTH JEDDAH)

TROPICAL CYCLONE ADVISORY NO. 12 FOR NORTH INDIAN OCEAN (THE BAY OF BENGAL AND ARABIAN SEA) VALID FOR NEXT 120 HOURS ISSUED AT 1130 UTC OF 04.12.2023 BASED ON 0900 UTC OF 04.12.2023

SUB: SEVERE CYCLONIC STORM "MICHAUNG" (PRONOUNCED AS "MIGJAUM") OVER WEST CENTRAL AND ADJOINING SOUTHWEST BAY OF BENGAL OFF SOUTH ANDHRA PRADESH AND NORTH TAMILNADU COASTS

THE SEVERE CYCLONIC STORM "MICHAUNG" (PRONOUNCED AS "MIGJAUM") OVER WESTCENTRAL AND ADJOINING SOUTHWEST BAY OF BENGAL OFF SOUTH ANDHRA PRADESH AND ADJOINING NORTH TAMILNADU COASTS MOVED NORTHWESTWARDS WITH A SPEED OF 10 KMPH DURING PAST 06 HOURS AND LAY CENTERED AT 0900 UTC OF TODAY, THE 4TH DECEMBER, 2023, NEAR LATITUDE 13.7°N AND LONGITUDE 80.7°E, ABOUT 100 KM NORTHEAST OF CHENNAI (43279), 120 KM SOUTHEAST OF NELLORE (43245), 220 KM NORTH-NORTHEAST OF PUDUCHERRY (43331),250 KM SOUTH OF BAPATLA (43220) AND 280 KM SOUTH OF MACHILIPATNAM (43185).

IT IS LIKELY TO INTENSIFY GRADUALLY AND MOVE NEARLY NORTHWARDS ALMOST PARALLEL AND CLOSE TO SOUTH ANDHRA PRADESH COAST AND CROSS SOUTH ANDHRA PRADESH COAST BETWEEN NELLORE AND MACHILIPATNAM, CLOSE TO BAPATLA BY 0600 UTC OF 5TH DECEMBER AS A **SEVERE CYCLONIC STORM** WITH A MAXIMUM SUSTAINED WIND SPEED OF 90-100 KMPH GUSTING TO 110 KMPH.

TRACK AND INTENSITY FORECASTS:

DATE/TIME (UTC)	POSITION (LAT. ⁰ N/ LONG. ⁰ E)	MAXIMUM SUSTAINED SURFACE WIND SPEED (KMPH)	CATEGORY OF CYCLONIC DISTURBANCE
04.12.23/0900	13.7/80.7	90-100 KMPH GUSTING TO 110 KMPH	SEVERE CYCLONIC STORM
04.12.23/1200	14.1/80.5	95-105 KMPH GUSTING TO 115 KMPH	SEVERE CYCLONIC STORM
04.12.23/1800	14.7/80.4	95-105 KMPH GUSTING TO 115 KMPH	SEVERE CYCLONIC STORM
05.12.23/0000	15.3/80.4	90-100 KMPH GUSTING TO 110 KMPH	SEVERE CYCLONIC STORM
05.12.23/0600	15.8/80.4	90-100 KMPH GUSTING TO 110 KMPH	SEVERE CYCLONIC STORM
05.12.23/1800	16.7/80.8	60-70 KMPH GUSTING TO 80 KMPH	CYCLONIC STORM
06.12.23/0600	17.4/81.4	40-50 KMPH GUSTING TO 60 KMPH	DEPRESSION
06.12.23/1800	17.9/82.1	20-30 KMPH GUSTING TO 40 KMPH	WELL MARKED LOW PRESSURE AREA

INSAT-3D IMAGERY AT 0900 UTC OF 4TH DECEMBER, INDICATES THE ORGANISATION OF CLOUD MASS. ASSOCIATED INTENSITY IS T3.0. ASSOCIATED SCATTERED TO BROKEN LOW/MEDIUM CLOUDS WITH EMBEDED INTENSE TO VERY INTENSE CONVECTION LAY OVER SOUTH-WESTAND ADJOINING WEST-CENTRAL BAY OF BENGAL BETWEEN LATITUDE 10.0°N TO 18.0°N LONGITUDE 80.0E TO 87.0E. MINIMUM CLOUD TOP TEMPERATURE IS MINUS 93 DEGREE CELSIUS.

ASSOCIATED MAXIMUM SUSTAINED WIND SPEED IS 50 KNOTS GUSTING TO 60 KNOTS. ESTIMATED CENTRAL PRESSURE IS 992 HPA. SEA CONDITION IS LIKELY TO BE HIGH TO VERY HIGH OVER SOUTHWEST BAY OF BENGAL.

MADDEN JULIAN OSCILLATION (MJO) IS CURRENTLY IN PHASE 4 WITH AMPLITUDE GREATER THAN 1. SEA SURFACE TEMPERATURE IS 28° C AROUND SYSTEM. TROPICAL CYCLONE HEAT POTENTIAL IS 60-70 KJ/CM² OVER SOUTHWEST BOB. THE NCICS BASED FORECASTS FOR EQUATORIAL WAVES INDICATE STRENGTHENING OF WESTERLY WINDS ALONGWITH PRESENCE OF EQUATORIAL ROSSBY WAVES & MJO OVER SOUTH BOB AND EASTERLY WINDS OVER CENTRAL BOB TILL 4TH DECEMBER. ALL THESE LARGE SCALE FEATURES ARE FAVOURABLE FOR FURTHER INTENSIFICATION OF THE SYSTEM.


CURRENT ENVIRONMENTAL FEATURES INDICATE, THE LOW LEVEL VORTICITY OF ABOUT 250X10⁻⁶S⁻¹ AROUND SYSTEM CENTRE WITH VERTICAL EXTENSION UPTO 200 HPA LEVEL. POSITIVE LOW LEVEL CONVERGENCE HAS DECREASED AND IS ABOUT 10 X 10⁻⁵ S⁻¹ TO THE EAST OF SYSTEM CENTRE. POSITIVE UPPER LEVEL DIVERGENCE IS ABOUT 20 X 10⁻⁵ S⁻¹ TO THE NORTHEAST OF THE SYSTEM CENTRE WITH LESS DIVERGENCE EQUATORWARD. THERE IS MINIMAL CHANGE IN WIND SHEAR AND IS ABOUT 10-20 KNOTS OVER SOUTHWEST BOB. TOTAL PRECIPITABLE WATER IMAGERY IS INDICATING WARM MOIST AIR ADVECTION FROM NORTH AND NORTHEAST SECTOR.

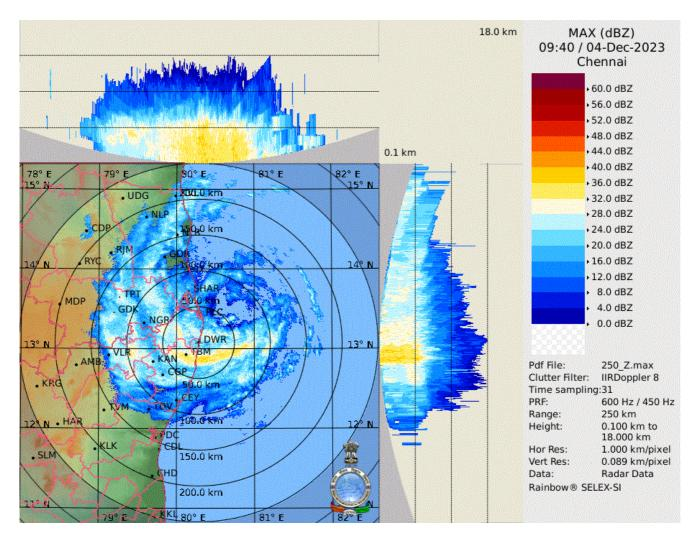
UPPER TROPOSPHERIC RIDGE RUNS ALONG 14⁰N. THE SYSTEM IS CLOSER TO THE RIDGE AND HENCE WOULD MOVE NEARLY NORTHWARDS TILL 5TH DECEMBER 0000 UTC AND RECURVE NORTHEASTWARDS THEREAFTER. UPPER TROPOSPHERIC WINDS ARE OF THE ORDER OF 50-60 KNOTS OVER NORTH ANDHRA PRADESH AND ODISHA COASTS. IT WOULD LEAD TO HIGHER WIND SHEAR.

MOST OF THE MODELS ARE INDICATING INTIAL NORTHWESTWARDS MOVEMENT TOWARDS ANDHRA PRADESH COAST. THE LANDFALL POINT IS VARYING BETWEEN LATITUDE 15.1-15.7 $^{\circ}$ N/80.0-80.3 $^{\circ}$ E. THE LANDFALL TIME IS VARYING BETWEEN 5TH/0000 UTC TO 5TH /0900 UTC.

CONSIDERING ALL THE ABOVE, THE SEVERE CYCLONIC STORM IS LIKELY TO INTENSIFY GRADUALLY AND MOVE NEARLY NORTHWARDS ALMOST PARALLEL AND CLOSE TO SOUTH ANDHRA PRADESH COAST AND CROSS SOUTH ANDHRA PRADESH COAST BETWEEN NELLORE AND MACHILIPATNAM, CLOSE TO BAPATLA BY 0600 UTC OF 5TH DECEMBER AS A **SEVERE CYCLONIC STORM** WITH A MAXIMUM SUSTAINED WIND SPEED OF 90-100 KMPH GUSTING TO 110 KMPH.

> (SHIBIN BALAKRISHNAN) SCIENTIST-D RSMC NEW DELHI

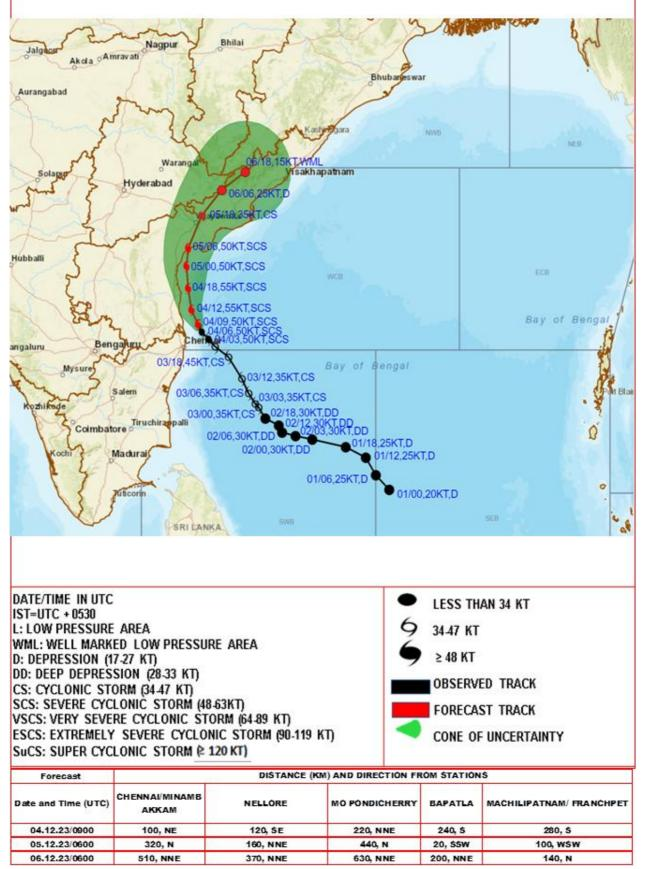




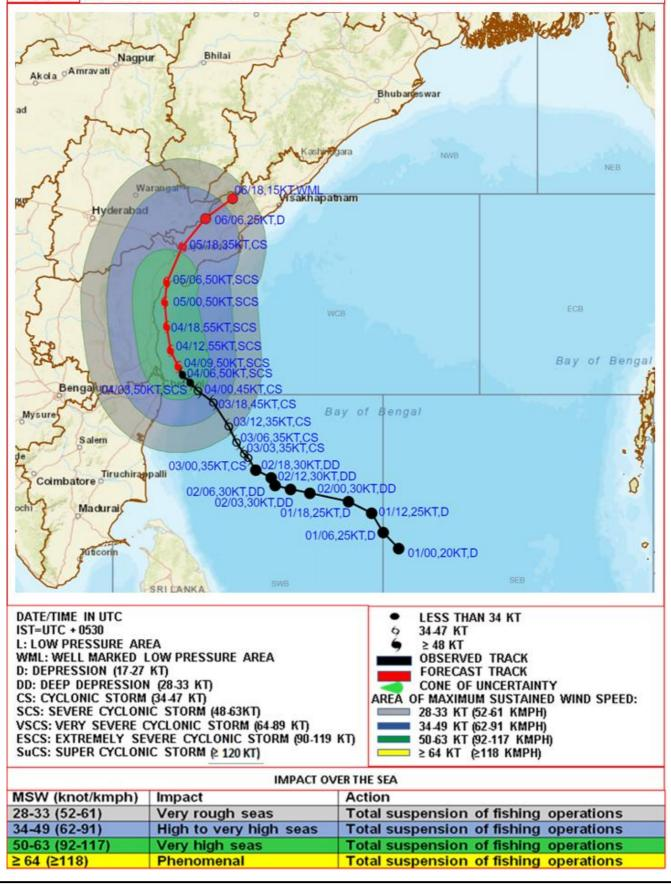
CHENNAI DWR

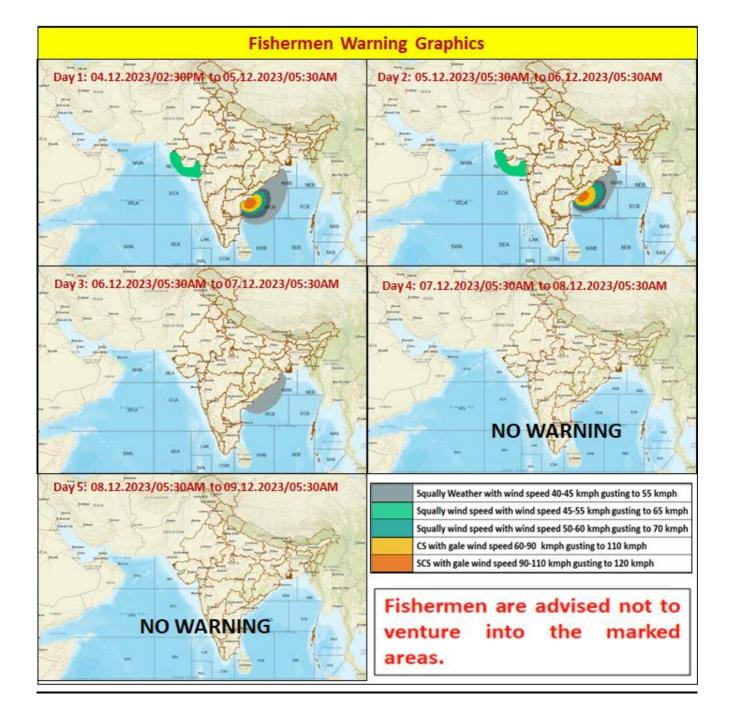


OBSERVED AND FORECAST TRACK ALONGWITH CONE OF UNCERTAINITY IN ASSOCIATION WITH SEVERE CYCLONIC STORM "MICHAUNG" OVER WESTCENTRAL & ADJOINING SOUTHWEST BAY OF BENGAL BASED ON 0900 UTC (1430 IST) OF 4TH DECEMBER 2023.

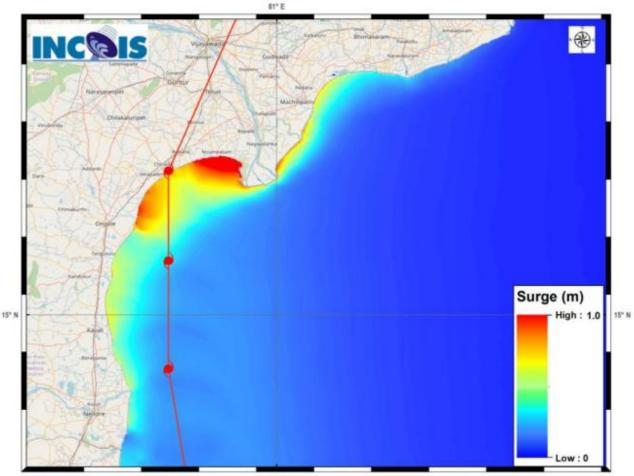


OBSERVED AND FORECAST TRACK ALONGWITH QUADRANT WIND IN ASSOCIATION WITH SEVERE CYCLONIC STORM "MICHAUNG" OVER WESTCENTRAL & ADJOINING SOUTHWEST BAY OF BENGAL BASED ON 0900 UTC (1430 IST) OF 4TH DECEMBER 2023.





Storm Surge Warning Graphics based on Forecast Track



81° E

STORM SURGE HEIGHT INFORMATION:

* The below listed surge heights are over and above astronomical tide.

MANDAL/TALUK	DISTRICT	STATE / UNION TERRITORY	NEAREST PLACE OF HABITATION		EXPECTED INUNDATION EXTENT (km)
Repalle	Guntur	Andhra Pradesh	Repalle	0.4-1.0	Upto 0.25
Avanigadda	Krishna	Andhra Pradesh	Ramakrishnapuram	0.3-0.8	Upto 0.25
Bapatla	Guntur	Andhra Pradesh	Bapatla	0.4-0.8	Upto 0.19
Chirala	Prakasam	Andhra Pradesh	Kotha Peta (Rural)	0.4-0.6	Upto 0.12
Machilipatnam	Krishna	Andhra Pradesh	Perupalem	0.2-0.5	Upto 0.16
Ongole	Prakasam	Andhra Pradesh	Kanuparthi	0.2-0.6	Upto 0.15
Sullurpeta	Nellore	Andhra Pradesh	Duggaraja Patnam	0.2-0.8	Upto 0.18

Hazard Map with CYCLONIC STORM "MICHAUNG" Over Southwest Bay of Bengal

